## Maldives Land and Survey Authority,

MINISTRY OF HOUSING AND INFRASTRUCTURE Ameenee Magu, Maafannu, Male', 20392, Maldives. Office (PABX): +(960) 3004300, Fax: +(960) 3004254 Email: survey@mhe.gov.mv





CONTROL POINT DETAILS		Station Number PSM 5853				
Coordinate Information						
Geodetic		Grid				
	WGS 84		UTM Zone 43			
Lat:	4° 18' 40.537443" N	E:	317736.718			
Long:	73° 21' 27.550579" E	N:	476729.246			
Ellp Height:	-93.585	Orth Height:	2.585			
Island Name:	Centara Reserve	Date:	02-06-2022			

Monument description & method of survey:


- Concrete casted in situ to a 0.3m diameter pvc pipe, 1m in length, 1.5m s/s rod driven to ground as the centre with special cap to mark the centre. Monument labelled with s/s plate stating the point ID "5853"

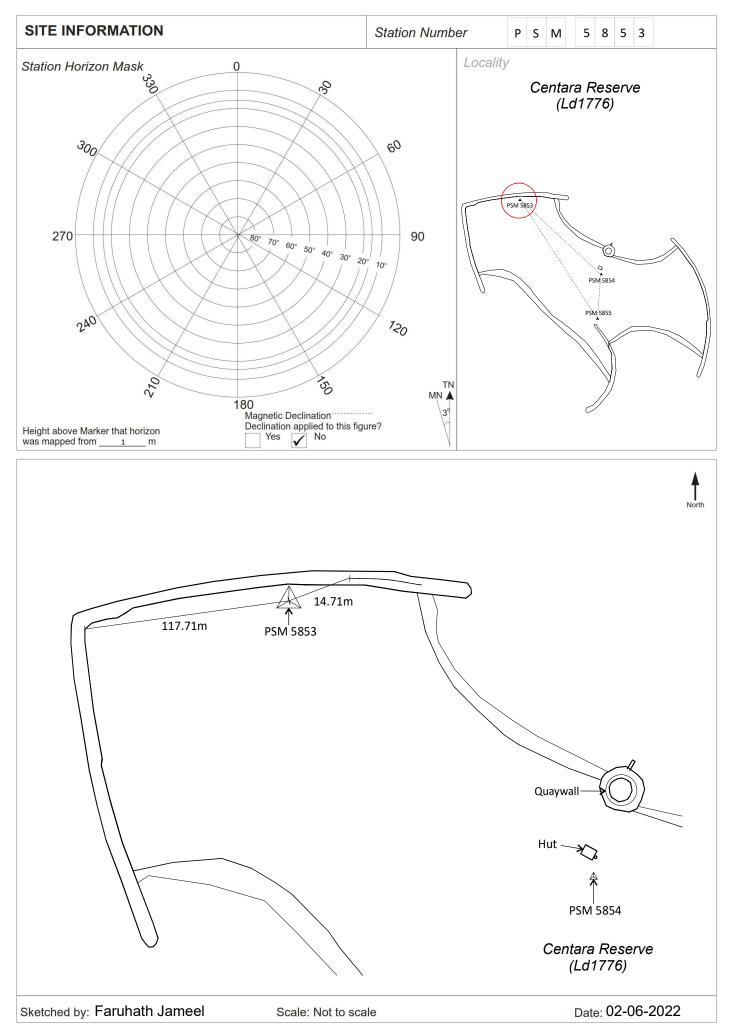
- Ground level
- GNSS Static Survey method.
- Vertical height corrected to Male PD (MSL established in 1996 for Male GPS01)

General site condition & access:

- Newly reclaimed land.
- No vegetation.

Owner: Lagoon Assets Pvt Ltd





MALDIVES LAND AND SURVEY AUTHORITY, MINISTRY OF HOUSING AND INFRASTRUCTURE, Ameenee Magu, Maafannu, Male', 20392, Maldives, Office (PABX): +(960) 3004300, Fax: +(960) 3004254, Email: survey@mhe.gov.mv, Web: www.surveyofmaldives.gov.mv, www.mhe.gov.mv

## Maldives Land and Survey Authority,

MINISTRY OF HOUSING AND INFRASTRUCTURE Ameenee Magu, Maafannu, Male', 20392, Maldives. Office (PABX): +(960) 3004300, Fax: +(960) 3004254 Email: survey@mhe.gov.mv



Web: www. surveyofmaldives.gov.mv, www.mhe.gov.mv

CONTROL POINT DETAILS		Station Number PSM 5854				
Coordinate Information						
Geodetic		Grid				
	WGS 84		UTM Zone 43			
Lat:	4° 18' 35.564654" N	E:	317910.557			
Long:	73° 21' 33.198863" E	N:	476576.122			
Ellp Height:	-93.567	Orth Height:	2.606			
Island Name:	Centara Reserve	Date:	02-06-2022			

Monument description & method of survey:


- Concrete casted in situ to a 0.3m diameter pvc pipe, 1m in length, 1.5m s/s rod driven to ground as the centre with special cap to mark the centre. Monument labelled with s/s plate stating the point ID "5854"

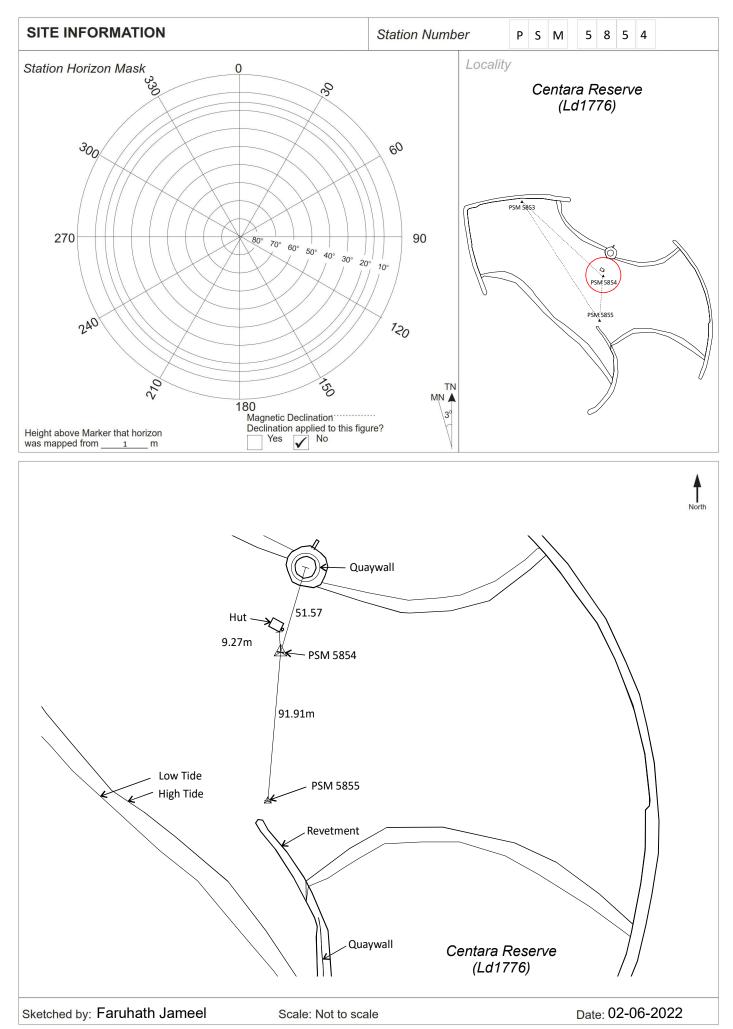
- Ground level
- GNSS Static Survey method.
- Vertical height corrected to Male PD (MSL established in 1996 for Male GPS01)

General site condition & access:

- Newly reclaimed land.
- No vegetation.
- Monument located near the hut.

Owner: Lagoon Assets Pvt Ltd





MALDIVES LAND AND SURVEY AUTHORITY, MINISTRY OF HOUSING AND INFRASTRUCTURE, Ameenee Magu, Maafannu, Male', 20392, Maldives, Office (PABX): +(960) 3004300, Fax: +(960) 3004254, Email: survey@mhe.gov.mv, Web: www.surveyofmaldives.gov.mv, www.mhe.gov.mv

## Maldives Land and Survey Authority,

MINISTRY OF HOUSING AND INFRASTRUCTURE Ameenee Magu, Maafannu, Male', 20392, Maldives. Office (PABX): +(960) 3004300, Fax: +(960) 3004254 Email: survey@mhe.gov.mv



## Web: www. surveyofmaldives.gov.mv, www.mhe.gov.mv

CONTROL POINT DETAILS		Station Number PSM 5855				
Coordinate Information						
Geodetic		Grid				
	WGS 84		UTM Zone 43			
Lat:	4° 18' 32.582997" N	E:	317902.681			
Long:	73° 21′ 32.949834″ E	N:	476484.550			
Ellp Height:	-93.635	Orth Height:	2.539			
Island Name:	Centara Reserve	Date:	02-06-2022			

Monument description & method of survey:


- Concrete casted in situ to a 0.3m diameter pvc pipe, 1m in length, 1.5m s/s rod driven to ground as the centre with special cap to mark the centre. Monument labelled with s/s plate stating the point ID "5855"

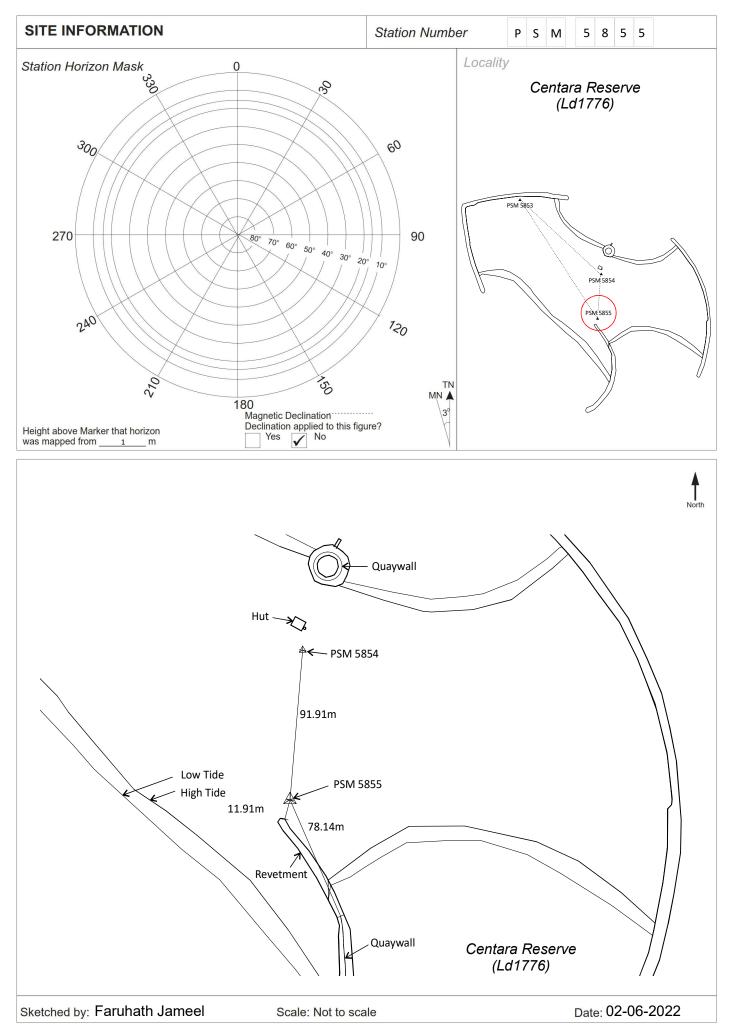
- Ground level
- GNSS Static Survey method.
- Vertical height corrected to Male PD (MSL established in 1996 for Male GPS01)

General site condition & access:

- Newly reclaimed land.
- No vegetation.

Owner: Lagoon Assets Pvt Ltd





MALDIVES LAND AND SURVEY AUTHORITY, MINISTRY OF HOUSING AND INFRASTRUCTURE, Ameenee Magu, Maafannu, Male', 20392, Maldives, Office (PABX): +(960) 3004300, Fax: +(960) 3004254, Email: survey@mhe.gov.mv, Web: www.surveyofmaldives.gov.mv, www.mhe.gov.mv